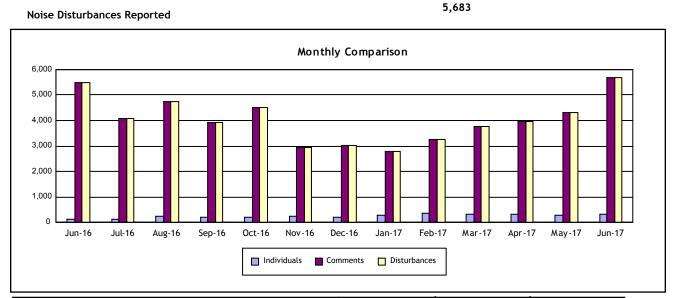


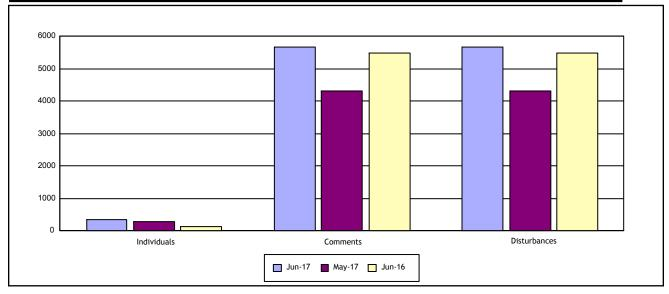
Period: June 2017

Individuals Submitting Noise Comments 330

Noise Comments Received 5,683

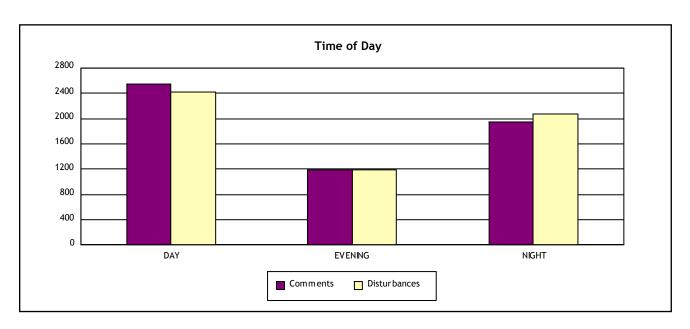


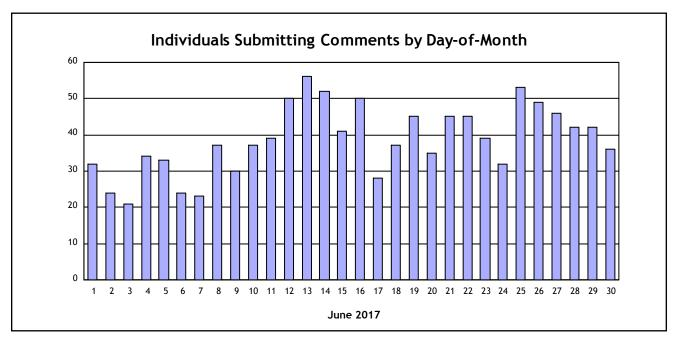
	June 2017	May 2017	% Change	June 2016	% Change
Individuals	330	285	16%	125	164%
Comments	5,683	4,307	32%	5,478	4%
Disturbances	5,683	4,307	32%	5,478	4%





	Day	Evening	Night	
	( 7:00 am - 7:00 pm)	(7:00 pm - 10:00 pm)	(10:00 pm - 7:00 am)	
Comments	2,550	1,188	1,945	
Disturbances	2,425	1,189	2,069	







City	Individuals	Comments	Percentage of Comments*
Alhambra	1	2	< 1%
Culver City	56	791	14%
El Segundo	4	30	< 1%
Hawthorne	27	71	1%
Hermosa Beach	7	11	< 1%
Hillsborough	1	1	< 1%
Huntington Beach	1	1	< 1%
Inglewood	18	43	< 1%
La Habra	1	3	< 1%
Lawndale	1	1	< 1%
Los Angeles	122	2950	52%
Malibu	1	1	< 1%
Manhattan Beach	8	17	< 1%
Montebello	1	2	< 1%
Monterey Park	36	1315	23%
Newbury Park	1	3	< 1%
Pacific Palisades	2	45	< 1%
Playa Del Rey	8	31	< 1%
Rancho Palos Verdes	1	2	< 1%
Redondo Beach	11	25	< 1%
Rosemead	3	43	< 1%
Santa Monica	12	259	5%
Thousand Oaks	1	15	< 1%
Westchester	1	2	< 1%
Westminster	1	2	< 1%
Whittier	4	17	< 1%
TOTAL	330	5683	0 10 20 30 40 50 60 70 80 90 100

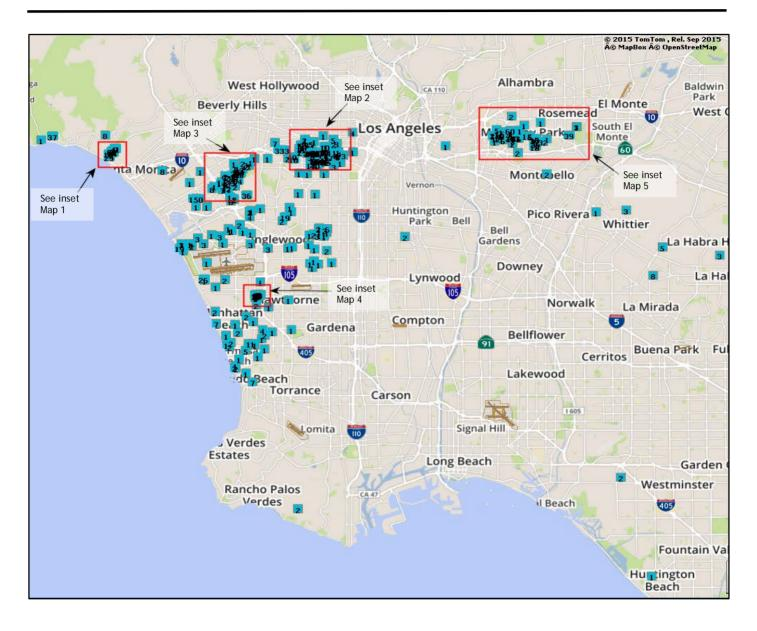
 $<sup>\</sup>ensuremath{^{*}}\xspace$  All percentages are rounded to the nearest whole number.



## **Comment Distribution Map**

Los Angeles International Airport

Period: June 2017



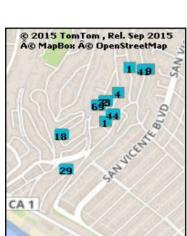
\*Box indicates the location of individual and the number within the box indicates number of comments submitted Note: Not included in map are comments received from Hillsborough, Newbury Park, and Thousand Oaks, CA.



## **Comment Distribution Map**

Los Angeles International Airport

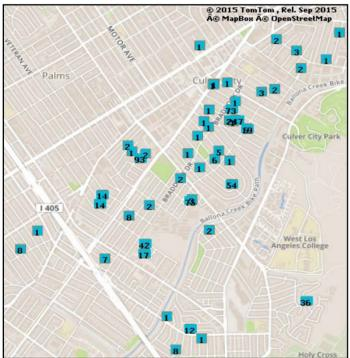
Period: June 2017



© 2015 TomTom , Rel. Sep 2015 © MapBox © OpenStreetMap VENICE BLVD Angelus Rosedale Cemetery 110 SANTA MONICA FWY W 30TH ST W JEFFERSON BLVD W 3 3 H ST W 36TH ST Map 2

Map 1

Map 3



© 2015 TomTom , Rel. Sep 2015 © MapBox © OpenStreetMap VIATION HINDRY Map 4

@ 2015 TomTom , Rel. Sep 2015 ® MapBox ® OpenStreetMap Rosemead 39 2

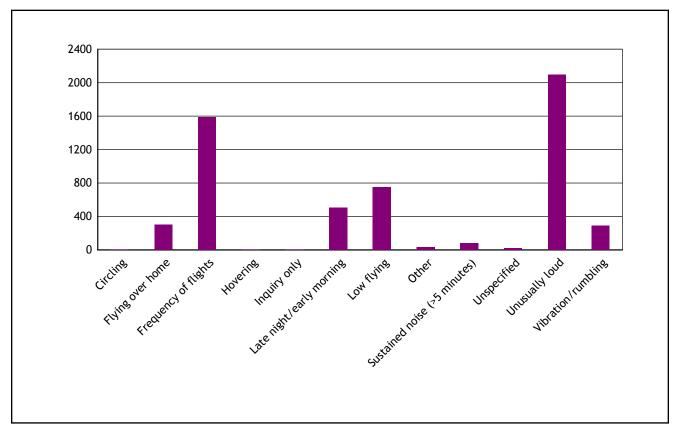
Map 5

\*Box indicates the location of the individual and the number within the box indicates number of comments submitted



Period: June 2017

Type of Disturbance*	Number of Comments		
Circling	5		
Flying over home	304		
Frequency of flights	1585		
Hovering	6		
Inquiry only	2		
Late night/early morning	509		
Low flying	749		
Other	33		
Sustained noise (>5 minutes)	82		
Unspecified	23		
Unusually loud	2094		
Vibration/rumbling	291		
TOTAL	5,683		



Note: \* As reported by individuals.



## Aircraft Noise Community Response Report Operations Receiving Two or More Comments Los Angeles International Airport

Date	Time	Operator/ Flight No.	Aircraft Type	Runway	Operation Detail	Comment Count
06/12/2017	2:31:35	EVA619	B744	06R	East Departure during West Ops	11
06/02/2017	2:29:40	AAL193	B77W	07R	East Departure during Over Ocean	4
06/12/2017	5:02:00	AAL193	B77W	06R	East Departure during West Ops	3
06/04/2017	2:21:36	AAL193	B77W	07R	East Departure during West Ops	2
06/05/2017	2:37:55	AAL193	B77W	07R	East Departure during West Ops	2
06/26/2017	2:51:23	QFA16	B744	06R	East Departure during West Ops	2

<u>Note</u>	
AAL	AMERICAN AIRLINES
EVA	EVA AIRWAYS
QFA	QANTAS AIRWAYS, LTD



Aircraft Noise Community Response Report

Deviations from Over-Ocean Operations
( Between Midnight and 0630 Hours )

Los Angeles International Airport

Date	Start Time	End Time	<b>Duration</b> (hours:mins:secs)	Flow	Reason
6/1/2017	00:00:00	06:29:59	06:29:59	West Flow	Runway Closure (25L)
6/2/2017	00:00:00	00:36:59	00:36:59	West Flow	Unknown
6/2/2017	06:21:00	06:29:59	00:08:59	West Flow	West Operations Transition
6/3/2017	00:00:00	06:29:59	06:29:59	West Flow	Unknown
6/4/2017	00:00:00	06:29:59	06:29:59	West Flow	Unknown
6/5/2017	00:00:00	06:29:59	06:29:59	West Flow	Low Ceilings
6/6/2017	00:00:00	06:29:59	06:29:59	West Flow	Low Ceilings
6/7/2017	00:00:00	06:29:59	06:29:59	West Flow	Low Ceilings
6/8/2017	00:00:00	06:29:59	06:29:59	West Flow	Low Ceilings
6/9/2017	00:00:00	06:29:59	06:29:59	West Flow	Flight Check
6/10/2017	00:00:00	06:29:59	06:29:59	West Flow	Low Ceiling And Construction
6/11/2017	00:00:00	00:19:59	00:19:59	West Flow	Unknown
6/11/2017	06:10:00	06:29:59	00:19:59	West Flow	SoCal TRACON Decision
6/12/2017	00:00:00	06:29:59	06:29:59	West Flow	Runway Closure (25L)
6/13/2017	00:00:00	06:29:59	06:29:59	West Flow	Runway Closure (25L)
6/14/2017	00:00:00	06:29:59	06:29:59	West Flow	Runway Closure (25L)
6/15/2017	00:00:00	06:29:59	06:29:59	West Flow	Runway Closure (25L)
6/16/2017	00:00:00	00:28:59	00:28:59	West Flow	Volume
6/16/2017	04:30:00	06:29:59	01:59:59	West Flow	Weather
6/17/2017	00:00:00	06:29:59	06:29:59	West Flow	Volume And Low Ceilings
6/18/2017	00:00:00	06:29:59	06:29:59	West Flow	Weather
6/19/2017	00:00:00	06:29:59	06:29:59	West Flow	Weather
6/20/2017	00:00:00	06:29:59	06:29:59	West Flow	Low Visibility
6/21/2017	00:00:00	06:29:59	06:29:59	West Flow	Weather



Aircraft Noise Community Response Report

Deviations from Over-Ocean Operations
( Between Midnight and 0630 Hours )

Los Angeles International Airport

Date	Start Time	End Time	<b>Duration</b> (hours:mins:secs)	Flow	Reason
6/22/2017	00:00:00	06:29:59	06:29:59	West Flow	Weather
6/23/2017	00:00:00	06:29:59	06:29:59	West Flow	Weather
6/24/2017	00:00:00	06:29:59	06:29:59	West Flow	Runway Closure
6/25/2017	00:00:00	00:59:59	00:59:59	West Flow	Unknown
6/25/2017	06:18:00	06:29:59	00:11:59	West Flow	West Operations Transition
6/26/2017	00:00:00	06:29:59	06:29:59	West Flow	Runway Closure (25L)
6/27/2017	00:00:00	06:29:59	06:29:59	West Flow	Runway Closure (25L)
6/28/2017	00:00:00	00:53:59	00:53:59	West Flow	Runway Closure (25L)
6/28/2017	04:23:00	06:29:59	02:06:59	West Flow	Runway Closure (25L)
6/29/2017	00:00:00	01:09:59	01:09:59	West Flow	Unknown
6/29/2017	05:09:00	06:29:59	01:20:59	West Flow	Unknown
6/30/2017	00:00:00	06:29:59	06:29:59	West Flow	Runway Closure (25R)